International Journal of Research in Social Sciences Vol. 9 Issue 3, March 2019, ISSN: 2249-2496 Impact Factor: 7.081

Journal Homepage: http://www.ijmra.us, Email: editorijmie@gmail.com

Double-Blind Peer Reviewed Refereed Open Access International Journal - Included in the International Serial Directories Indexed & Listed at: Ulrich's Periodicals Directory ©, U.S.A., Open J-Gage as well as in Cabell's Directories of Publishing Opportunities, U.S.A

SPATIAL AND TEMPORAL ANALYSIS OF CRIME AGAINST WOMEN IN NANDED CITY

<u>Dr. Parag A. Khadke^{*} Miss. Kalpana R. Kamble^{**} Mr.Raju U Kharat**</u>

ABSTRACT

Present paper focus on the crime against women in Nanded city.Crimeagainst women has currently become a big issue and it can't be ignored anymore becausewomen are part of our country and they represent half the population of our country. There is a different kind of crime against women and women can be victims of this crime at any place like home, public place and workplace. Increasing crime and cruelty against women is not only a topic of serious anxiety, but also a topic of deeper contemplation.Crime and criminalities arerelated with urban environment. According to the National Crime Records Bureau of India (NCRB), reported total incidents of crime against women have 338954 (crime rate is 55.2 per one lakh of population)and in Maharashtra reported incidents of crime against women have 31388 (crime rate is 54.6per one lakh of population) during 2016.

In the present study five crimes are selected i.e. Rape, Dowry Death, Kidnapping &Abduction, Molestation, Dowry or Cruelty by Husband or His Relatives for Dowry etc. Analysis includes the number of registered cases at each police station from the year 2013 to 2017are respectively 175(2013),116(2014), 142 (2015), 158(2016) and 164(2017). The collected data has been analyzed by using different quantitative, statistical techniques and computer based software. Google Earth application was also used to identify the crime hotspots in the Nanded city.

Key Word: Crime, women, GIS, Google Earth

^{*} HOD Geography, Associate Professor and Research Guide

^{**} Research Scholar,

School of Earth Sciences, S.R.T.M. University, Nanded -Maharashtra

INTRODUCTION:

Crime is a social occurrence which distresses the well fare of the society, its association and development that is why crime is seen seriously by society. A typical behavior pattern has been created for each community to have a strong foundation and management.

Crime against women is the reality, which has to be spreads in a wider range so that there is more awareness in culture. Often awkward situations by men are ignored and go unreported, as the women fear that the police may further victimize them. However, it must also be recognized that crime against women has existed over the ages both in the form of domestic violence and social violence. Crime against women is neither culture specific nor region specific. It is uniformly distributed in every society. The difference in statistical figures on crime against women in every country is in degree and scale. Crimes such as wife beating, harassment, dowry death etc. also depends on the culture and status of women in different societies. While in India, reporting is low, as it is a social stigma to report incidences of sexual assault and harassment.

GIS allows police personnel to plan effectively for emergency responses, determine mitigation priorities, analyses historical events, and predict future events. It can also be used to get critical information to emergency responders upon dispatch or incident to assist in tactical planning and response. The cartographic representation has some advantages such as visual analysis and statistics of crime, aggregate information in spatial matrix, produce thematic maps all of which help to communicate the results of the analysis. Spatial incidents and hot spot analysis of Crime data can be visualized in three dimensional environments. This allows law enforcement agencies to understand where crime is occurring as well as determine if there are any patterns. Areas of high crime density are known as hot spots. A decision support system can be generated using GIS for Crime reduction and mapping.

1.2 STUDY AREA:

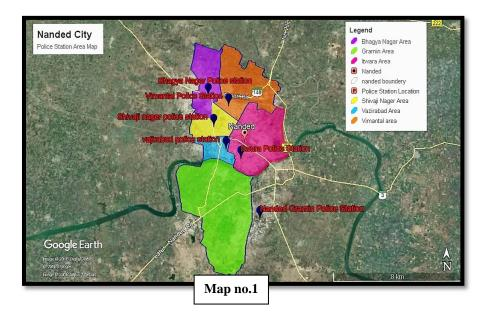
Nanded is an ancient city situated on the left bank of Godavari River.Nanded City located between 19°5'52" to 19°12'31" North latitude and 77°16'55" to77°21'1" East Longitude. It has an area of 61. 44 Sq. Km. area and is the eighth largest city in Maharashtra.The river Godavari divided the city of Nanded into two parts,the old Nanded is situated on the left bank of Godavari (20.62 Sq km area) and new Nanded includes Waghala and other six villages on the right banks of the Godavari (40.82 Sq km area).The geographical area of New Nanded is double than the old Nanded.Nanded city is the central place among the Yavatmal, Latur, Parbhani of Maharashtra,

Hyderabad, Adilabad and Nizamabad of Telangana and Bidar of Karnataka.Nanded has a population of 550,439 as of the 2011 census. There is a sex ratio of 932 females per 1,000 males in the municipal corporation.

In Nanded City include 6 Police Station of Bhagyanager Police Station, shivajinager Police Station, Vazirabad Police Station, Itwara Police Station, NandedGramin Police Station and Vimantal police Station.Nanded It is increasing rapidly as industrial centers, commercial complex, educational center and main point of economic, cultural, social and administrative activities of Marathwada region.

Sr. No.	ALL POLICE STATION IN NANDED CITY	LATITUDE	LONGITUDE
1	Vazirabad police station	19° 9'12.52"N	77°18'48.44"E
2	ShivajiNager police station	19° 9'57.95"N	77°18'20.38"E
3	BhagyaNager police station	19°11'1.62"N	77°18'6.85"E
4	Itwara police station	19° 8'53.68"N	77°19'21.53"E
5	Vimantal police station	19°10'40.48"N	77°18'53.36"E
6	NandedGramin police station	19° 6'56.62"N	77°20'3.67"E

Table no.1.1 Location of All Police Stations inNanded City



AIM AND OBJECTIVE:

The aim of research is GIS Based Analysis of Crime against Women in Nanded District, following are some objectives have been used during the research.

- 1. To analyze crime against women in Nanded City.
- 2. To study selected crimes against women in Nanded City.

METHODOLOGY:

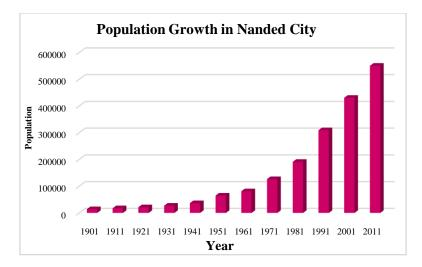
Present study was carried out using secondary data. The secondary data was collected through different urban police stations of Nanded city. Analysis includes the number of registered cases at each police station from the year 2013 – 2017. The collected data has been processed and analyzed by using different quantitative, statistical techniques and computer based GIS software's. The analysis of tables and representation of graphs, diagrams and maps has been done. Google Earth application is also used to identify the police station locations in the Nanded city.

Table no.1.2 GROWTH OF POPULATION IN NANDED CITY

Year	Population	Decadal	Growth In
Ital	Topulation	Decaual	Growth In
1901	14184	-	-
1911	17625	3441	24.26
1921	21417	3792	21.51
1931	26992	5572	26.01
1941	36689	9697	35.85
1951	65024	28335	77.23
1961	81087	16063	24.7
1971	126538	45451	56.05
1981	191269	64731	51.15
1991	309316	118047	61.71
2001	430733	121417	39.25
2011	550439	119706	27.79

(1901-2011)

Sources: Census of India - 1901 to 2011

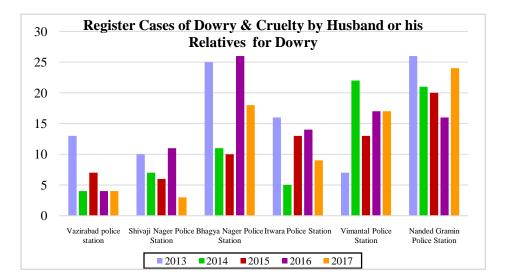


According to Census 1901, the population of Nanded City was 14184 in 1911, it has found increase to 17625 by 24.26 percent. In the year 1951, population was recorded 65024, it is increases 77.23, according to 1961 Census, and the total population has reached to 81087 persons. This is increase of 24.7 percent. Its percentage rate was comparatively decreased in 1951 decade. In the decade 2001, the total population of the Nanded City was 430733 persons and its percentage was 39.25 and in the census year 2011, total population of the Nanded City was 550439 persons by 27.79 percent.

 Table no. 1.3

 Register Cases of Dowry or Cruelty by Husband or His Relatives for Dowry InNanded Police Station 2013-2017

Sr. No.	Name of Police	0		s of Dov or His I Dowry	Total Crime	Total % of Crime		
	Station In Nanded City	2013	2014	2015	2016	2017	2013-2017	2013-2017
1	Vazirabad police station	13	4	7	4	4	32	6.92
2	ShivajiNager Police Station	10	7	6	11	3	37	8.00
3	BhagyaNager Police Station	25	11	10	26	18	90	19.48
4	Itwara Police Station	16	5	13	14	9	57	12.33
5	Vimantal Police Station	7	22	13	17	17	76	16.45
6	NandedGramin Police Station	26	21	20	16	24	170	36.79
	Total	101	52	62	76	66	462	100



According to table (2013-2017) is showing result of study about Registered 'Dowry or Cruelty by Husband or His Relatives for Dowry' Cases in Nanded city. The highest percentage(36.79) regarding 'Dowry or Cruelty by Husband or Relatives for Dowry' cases is registered in NandedGramin Police Station whereas the lowest percentages (6.92) of crime regarding 'Dowry or Cruelty by Husband or Relatives for Dowry' are registered in VazirabadPolice Station. The total number of crimes regarding 'Dowry or Cruelty by Husband or Relatives for Dowry' registered from the year 2013 to 2017under the IPC Section 498A is 462in Nanded city.

	2013-2017										
Sr. No.	Name of Police Station In Nanded City	Reg	istered (Cases Of	Total Crimes	Total % of Crime					
		2013	2014	2015	2016	2017	2013-2017	2013- 2017			
1	Vazirabad Police Station	2	3	6	3	5	19	9.69			
2	ShivajiNager Police Station	0	6	9	12	7	34	17.34			
3	BhagyaNager Police Station	7	5	5	4	10	31	15.81			
4	Itwara Police Station	9	5	5	3	5	27	13.77			
5	Vimantal Police Station	1	1	7	9	6	24	12.24			
6	NandedGramin Police Station	10	13	7	18	13	61	31.12			
	Total	33	35	36	43	45	196	100			

Table no. 1.4Registered Cases of Molestation in Nanded Police Station2013-2017

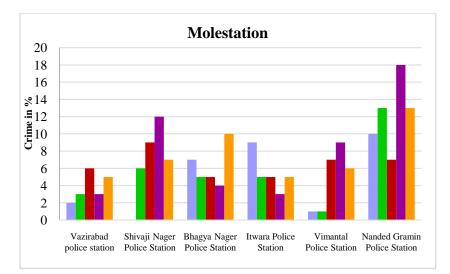
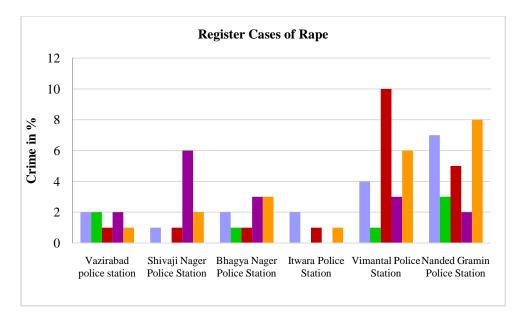


Table no.1.4is showing results of registered 'Molestation' Cases in Nanded city. In Nanded city 31.12% 'Molestation' cases are registered in NandedGramin Police Station and only9.69% 'Molestation' cases are registered in Vazirabad Police Station. The total numbers of crimes regarding Molestation are registered from the year 2013 to 2017 under the IPC Section 354A is 196 in Nanded city.

	2013-2017									
Sr.	Name of PoliceStation In		Registe	r Cases	Total	Total % of Crime				
No.	Nanded City	2013	2014	2015	2016	2017	Crime 2013-2017	2013-2017		
1	Vazirabad police station	2	2	1	2	1	8	9.87		
2	ShivajiNager Police Station	1	0	1	6	2	10	12.34		
3	BhagyaNager Police Station	2	1	1	3	3	10	12.34		
4	Itwara Police Station	2	0	1	0	1	4	4.93		
5	Vimantal Police Station	4	1	10	3	6	24	29.62		
6	NandedGramin Police Station	7	3	5	2	8	25	30.86		
	Total	14	6	9	14	15	81	100		

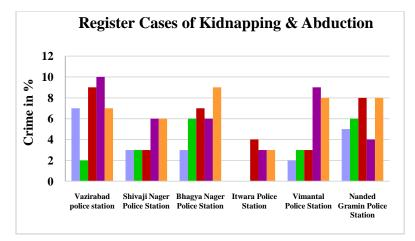
Table no. 1.5 Register Cases of Rape in Nanded Police Station 2013-2017



Above Table (2013-2017) is showing result of study about Registered 'Rape' Cases in Nanded city. In Nanded city the registered 'Rape' 30.86 percentage cases most in occurred in NandedGramin Police Station and in Vimantal Police Station 29.62 percentage is obtained. The lowest4.93percentage of registered cases in this crime isobtained inItwara Police Station and in Vajirabad Police Station 9.87 percentage is obtained. This is less than compare to NandedGramin. Than the total number of 'Rape (IPC Section 376)' cases of all police station is 81 inNanded city.

	2013-2017									
Sr. No.	Name of Police	Reg	ister Ca A	ses of Ki Abductio	Total Crime	Total % of Crime				
	Station In Nanded City	2013	2014	2015	2016	2017	2013-2017	2013-2017		
1	Vazirabad police station	7	2	9	10	7	35	22.87		
2	ShivajiNager Police Station	3	3	3	6	6	21	13.72		
3	BhagyaNager Police Station	3	6	7	6	9	31	20.26		
4	Itwara Police Station	0	0	4	3	3	10	6.53		
5	Vimantal Police Station	2	3	3	9	8	25	16.33		
6	NandedGramin Police Station	5	6	8	4	8	31	20.26		
	Total	20	20	33	24	31	153	100		

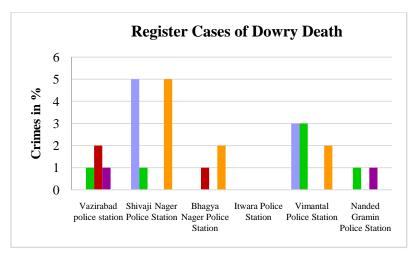
Table no. 1.6Register Cases of Kidnapping & Abduction in Nanded Police Station2013-2017



Above Table (2013-2017) is showing result of study about Registered 'Kidnapping & Abduction' Cases in Nanded city. The highest percentage 22.87regarding 'Kidnapping&Abduction' cases are registered in VazirabadPolice Station. The lowest percentage of registered cases in this crime isobtained 6.53 inItwara Police Station. Than the total number of 'Kidnapping & Abduction' (IPC Section 359) cases of all police stationsare153 inNanded city.

Sr. No.	Name of PoliceStation In	Reį	gister Ca	ises of D	Total Crime	Total % Of Crime				
	Nanded City	2013	2014	2015	2016	2017	2013-2017	2013-2017		
1	Vazirabad police station	0	1	2	1	0	4	14.28		
2	ShivajiNager Police Station	5	1	0	0	5	11	39.28		
3	BhagyaNager Police Station	0	0	1	0	2	3	10.71		
4	Itwara Police Station	0	0	0	0	0	0	0		
5	Vimantal Police Station	3	3	0	0	2	8	28.57		
6	NandedGramin Police Station	0	1	0	1	0	2	7.14		
	Total	7	3	2	1	7	28	100		

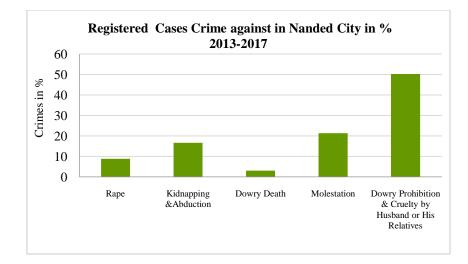
Table no. 1.7 Register Cases of Dowry Death in Nanded Police Station 2013-2014



Above Table (2013-2017) is showing result of study about Registered 'Dowry Death' Cases in Nanded city. The highest percentage (39.28) regarding Dowry Death cases registered in ShivajiNager Police Station whereas the lowest percentage (7.14) regarding Dowry Deathcases registered in NandedGramin Police Station. This is less than compare to ShivajiNager Region. Than the total number of 'Dowry Death' (IPC Section 304B) cases of all police stationsare28 in Nanded city.

Sr.N o.	Name Of Crimes	3-2017 Registered Crimes	Registered Crime in %
1	Rape	81	8.80
2	Kidnapping &Abduction	153	16.63
3	Dowry Death	28	3.04
4	Molestation	196	21.30
5	Dowry or Cruelty by Husband or His Relatives for Dowry	462	50.21
	TOTAL	920	100

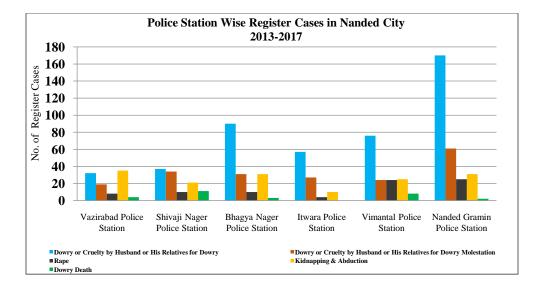
Table no. 1.8 Register Cases of Crime against Women in Nanded City 2013-2017



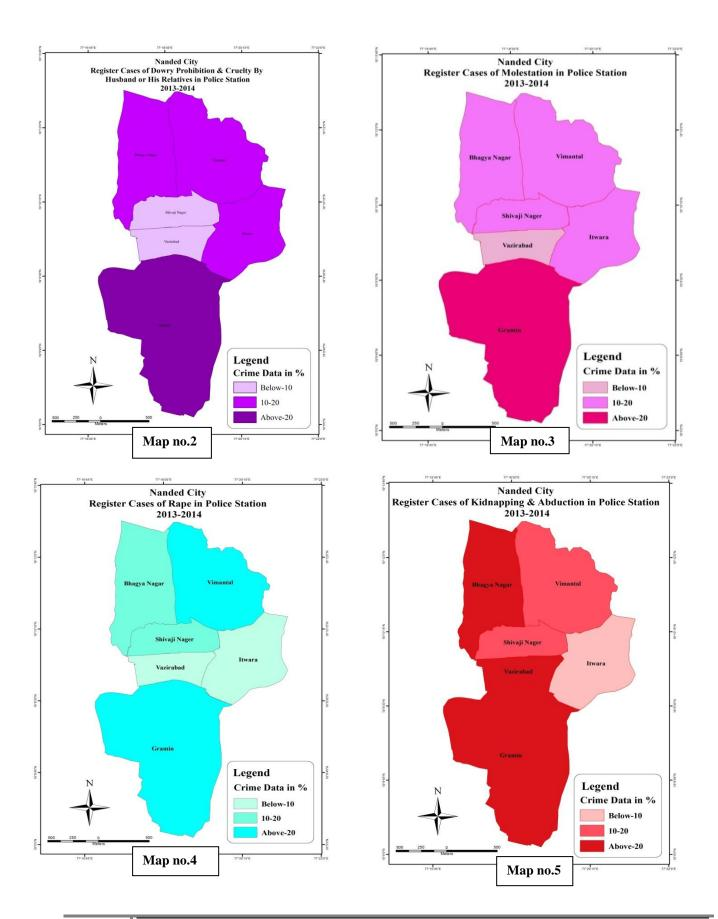
Above Table (2013-2017) is showing result of study about Total Number of Registered Cases of Crime against Women in Nanded city. The highest Total Number 462 regarding 'Dowry or Cruelty by Husband or His Relatives for Dowry' cases are registered in Nanded City. The lowest Total Number of registered cases of Dowry Death crime is obtained 28 inNanded City. Than the Registered Total Number of all Crimes are920 inNanded city.

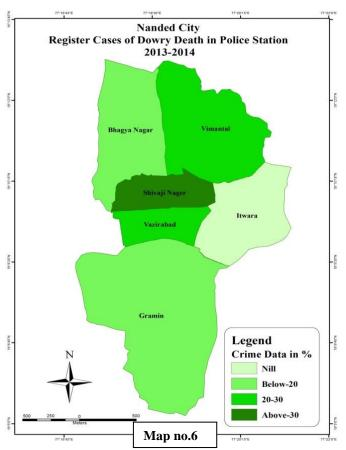
Sr. No.	Name of Police Station In Nanded City	Dowry or Cruelty by Husband or His Relatives for Dowry	Molestation	Rape	Kidnapping & Abduction	Dowry Death	Total Crime 2013- 2017	Total % Of Crime 2013- 2017
1	Vazirabad Police Station	32	19	8	35	4	98	10.65
2	ShivajiNager Police Station	37	34	10	21	11	113	12.28
3	BhagyaNager Police Station	90	31	10	31	3	165	17.93
4	Itwara Police Station	57	27	4	10	0	98	10.65
5	Vimantal Police Station	76	24	24	25	8	157	17.06
6	NandedGramin Police Station	170	61	25	31	2	289	31.41
	Total	462	196	81	153	28	920	100

Table no. 1.9Police Station Wise Register Cases in Nanded City2013-2017



In Nanded City the highest registered 'Dowry or Cruelty by Husband or his Relatives for Dowry' 170 number of cases most in Occurred in obtained in NandedGramin Police Station, Molestation 61, Rape 25 number of cases registered in Gramin Police Station and Kidnapping &Abduction 35 number of Cases registered in Vajirabad police station as well as Dowry Death 11 number of Cases Registered in ShivajiNager Police Station.





CONCLUSTION:

In it was noticed that, the highest percentage 36.79(170) regarding 'Dowry or Cruelty by Husband or Relatives for Dowry' cases are registered in NandedGramin Police Station whereas the lowest percentage 6.92(32) of crime regarding 'Dowry or Cruelty by Husband or Relatives for Dowry' are registered in Vazirabad Police Station. The registered 'Molestation'(61) 31.12% cases most in occurred in NandedGramin Police Station and the lowest number of registered cases in this crime is obtained(19) 9.69% in Police Station.InNanded Vazirabad city the registered 'Rape' (25) 30.86% cases most in occurred in NandedGramin Police Station. The

lowest number of registered cases in this crime is obtained (4) 4.93% in Itwara Police Station. The highest number of 'Kidnapping & Abduction' (35) 22.87% cases registered Vazirabad Police Station. In this case, the number of crimes records of both the police stations is identical. The lowest number of registered cases in this crime is obtained (10) 6.53% in Itwara Police Station. The registered 'Dowry Death' (11) 39.28% cases most in occurred in ShivajiNager Police Station. The lowest number of registered cases in this crime is obtained (2) 7.14% in NandedGramin Police Station. This is less than compare to ShivajiNager.

REFERENCES:

- 1) Ahuja Ram (2007). Crime against women. Rawat Publication. Jaipur.
- Aleaz Bonita (2009). Voices, Positions and Empowerment: Women in the Kolkata urban context. African Journal of Political Science and International Relations. Vol. 3 (3). Pp.077-083.
- 3) AnjanaKumari, Dr.Kapil Sharma, Dr. Manjusharma (Delhi, 2015): Predictive Analysis of Cyber Crime Against Women In India And Laws Prohibiting Them.
- Darshan Kumar jha (2015): Geography of Rape Crime in India: A Spatial Analysis of Official Data.
- 5) Gennaro F. Vito, Jeffrey R. Maahs and Ronald M. Holmes; "Criminology: Theory, Research and Policy", Jones and Bartlett Learning, 2006.

- 6) George Ferreira, Paulo Joao, Jose Martins-GIS for Crime Analysis: Geography for Predictive Models-Electronic Journals Information Systems Evaluation Volume-2015 pg no.36-49
- 7) Gibbons, Don C. 1977. Society, Crime, and Criminal Career s: Introduction Criminology. NJ: Englewood Cliffs, Prentice-Ha.
- 8) GoyelArun (2004). Violence and Protective Measures for Women Development and Empowerment. Deep and Deep Publications. New Delhi.
- Jitendrakumar, Sripati Mishra, NeerajTiwari Identification of Hot Spots and Safe Zones of Crime in Uttarpradesh, India: Geo-Spatial Analysis Approach- International Journal of Remote Sensing Applications, 2012, pg no.15-19.
- 10) Johnson, C.P., 2000. Crime Mapping and Analysis Using GIS. Geomatics 2000: Conference on Geomatics in Electronic Governance, January 2000, Pune.
- 11) K. R. Kamble and P A Khadke, "A Geographical Study of Health Care Facilities InNanded City Of Maharashtra (INDIA)", in International Journal of Physical and Social Sciences (Impact Factor-4.962, (ICV-9.0) ISSN No 2249-5894 Volume 4, (Issue 10) (Octo. 2014), P-238-254.
- 12) Krunal Patel, ParuThakkar, Leena Patel. Chandreshparekh GIS Based Decision Support System in Crime Mapping, Analysis and Identify Hot Spot in Ahmadabad city- Internatinal Journal of Modern Engineering Research-2014.
- 13) M. U. Deshmukh and P.A. Khadke, "The Status of Housing of slums in Nanded city", Asian journal of Research in social sciences and Humanities, A Peer Reviewed Refereed Monthly International Journal, Vol. 5, Issue 12, Nov Dec 2015, ISSN 2249-7315, Impact Factor 3.094, Page 70-77.
- 14) Mangoli R.N. and TaraseGanapati M. (2009). Crime against Women in India: A Statistical Review. International Journal of Criminology and Sociological Theory. Vol. 2. No. 2. Pp 292-302.
- 15) Manish Kumar (2015): Crime Against Women in India: A Geographical Analysis.
- 16) NCRB
- 17) R. U. Kharat and P. A. Khadke, (2018) "Spatio-Temporal Analysis Of Urban Population Growth And Distribution In Aurangabad City" International journal of research in Social Sciences, Vol. 8, Issue 3, ISSN 2249-2496, Peer Reviewed Impact Factor 7.081, 3 March 2018, P 428-440.
- 18) Seema (2013): A Geographical Study of Crime AgainstWomenin Haryana- A Case Study of Bahadurgarh District.
- 19) VirenderChhachhiya (2017): Spatio-Temporal Analysis of kidnapping and abduction of women in Chandigarh.